Utilizing Satellite Earth Observation Analyses and the Environment-Vulnerability-Decision-**Technology Modeling Framework to Support** the Yurok Tribe in Mitigating Climate Change Impacts through Natural Resource Management


Seamus Lombardo

Draper Scholar & PhD Candidate



Collaborating with the Yurok Tribe

 Working to supplement the ongoing innovative work of the Yurok Tribe in natural resource management







Challenges and Innovations in Resource Management

- <u>Challenges:</u> previous unsustainable logging practices and uncontrolled fires threaten forests
- Conservation-based forest management is a potential solution





Challenges and Innovations in Resource Management

- Challenges: Klamath River faces degradation and salmon depletion
- River restoration and removal of dams upstream represent solutions

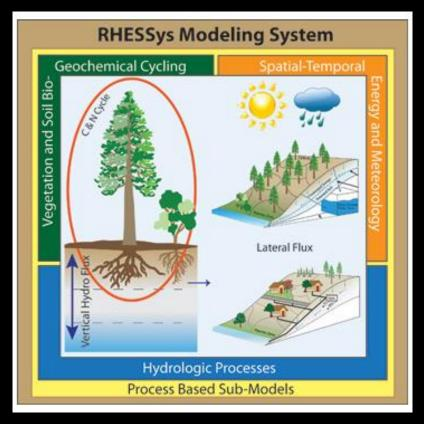


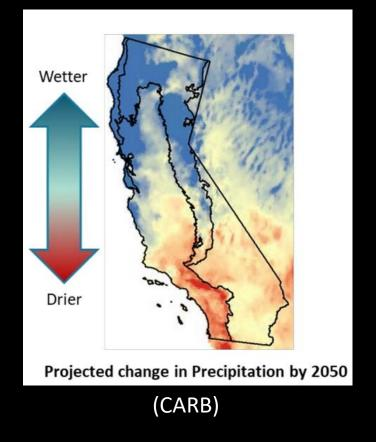




Challenges to Decision Making

Complex dynamics in the phenomena under examination make decision making challenging in natural resource management

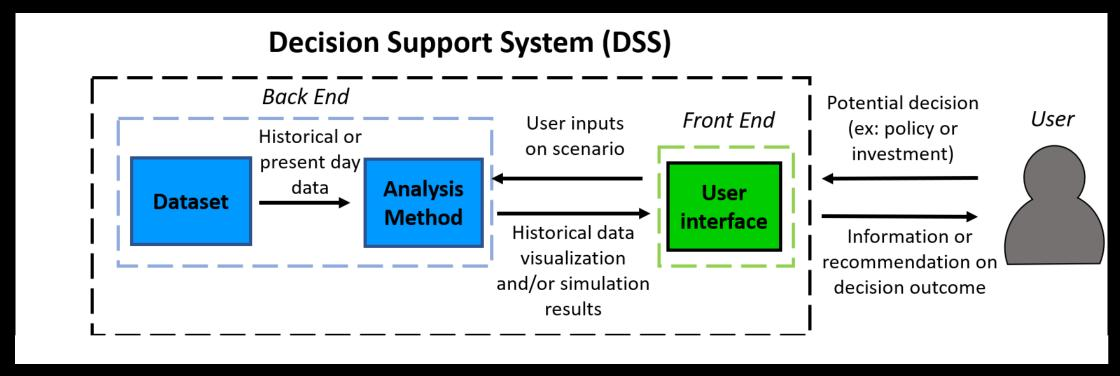




(RHESSys)

Decision Support Systems (DSS)


- Web-based decision support software systems can help address these challenges and facilitate informed decision making
- However, DSSs often fail to benefit users in sustainable development, or are not employed as often as expected due to lack of stakeholder engagement



Stakeholder Interviews and Analysis - Yurok


• Interviews conducted with stakeholders inside and outside the Tribe as inputs for targeting of analyses to stakeholder objectives

Stakeholder Category	Stakeholder Organization
Yurok Tribe	Carbon Projects – NRD
	Forestry - NRD
	River Restoration –NRD
	Wildlife – NRD
	Information Technology
	Geospatial Information Technology
State and Federal Government	CA Governor Tribal Advisor
	US Forest Service
Non Profits	Nature Conservancy
	Humboldt Area Foundation



Site Visit – Yurok Tribe

- Gathered geolocated tree species information to incorporate into analyses
- Learned about forest management techniques





Site Visit – Yurok Tribe

Learned about Yurok Tribe culture and Tribe's relationship to natural resources



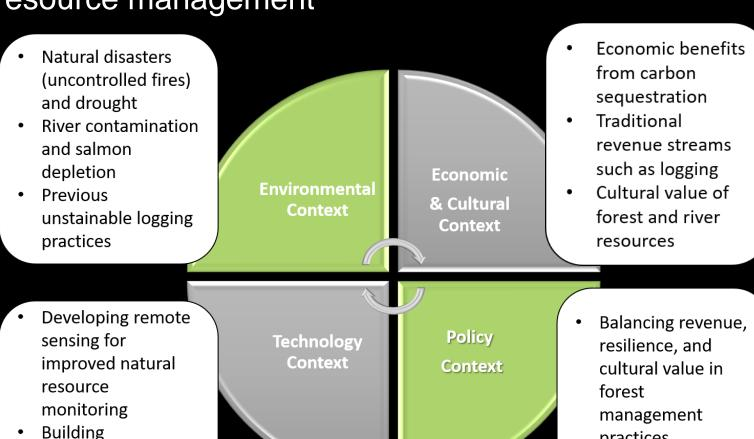
Challenges to Decision Making

institutional

infrastructure

knowledge and IT

Intersecting societal domains pose another challenge to decision makers in natural resource management



practices

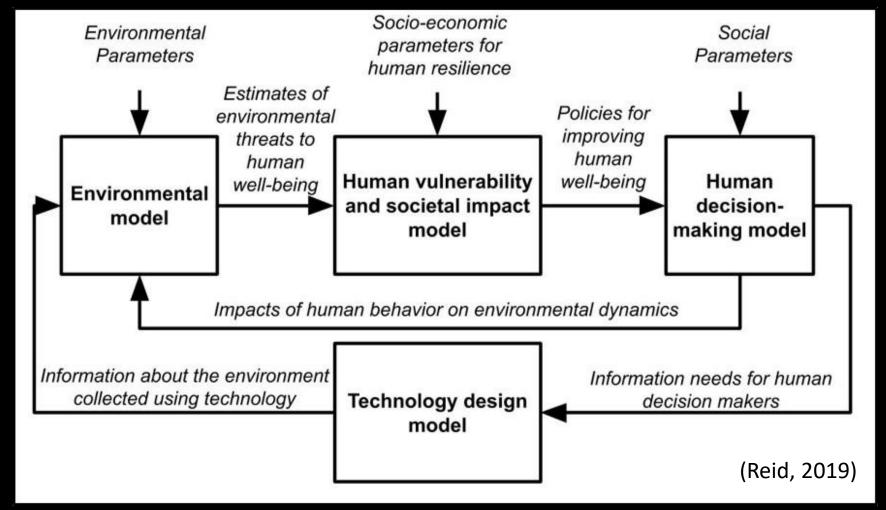
Targeting river

restoration efforts

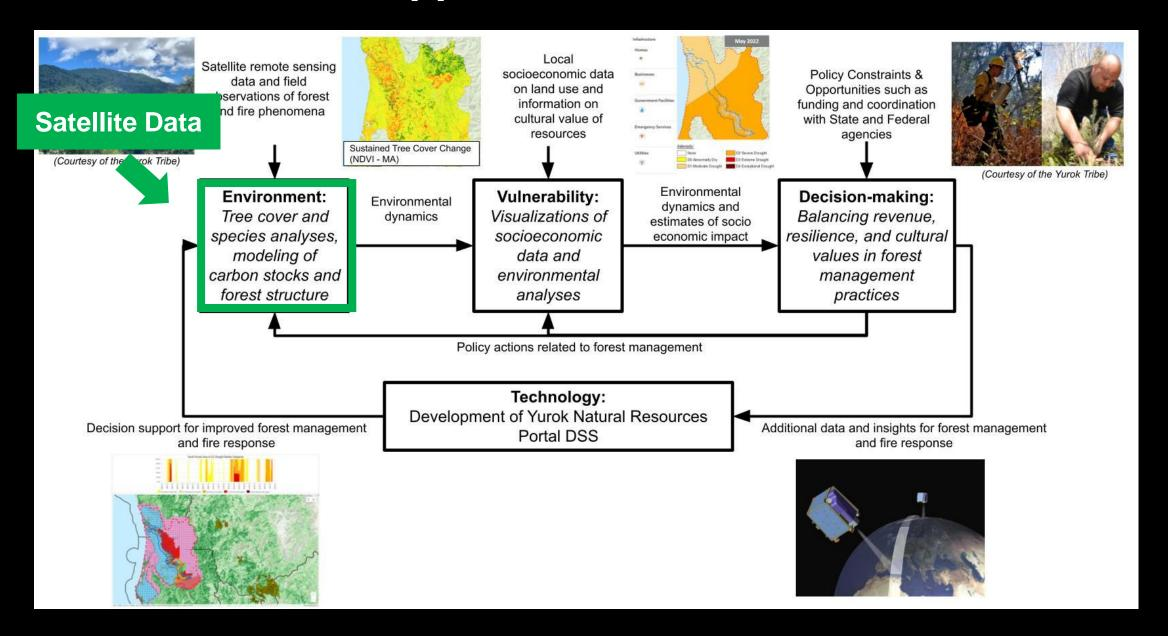
10

EVDT

The EVDT framework considers relevant societal components to guide DSS development

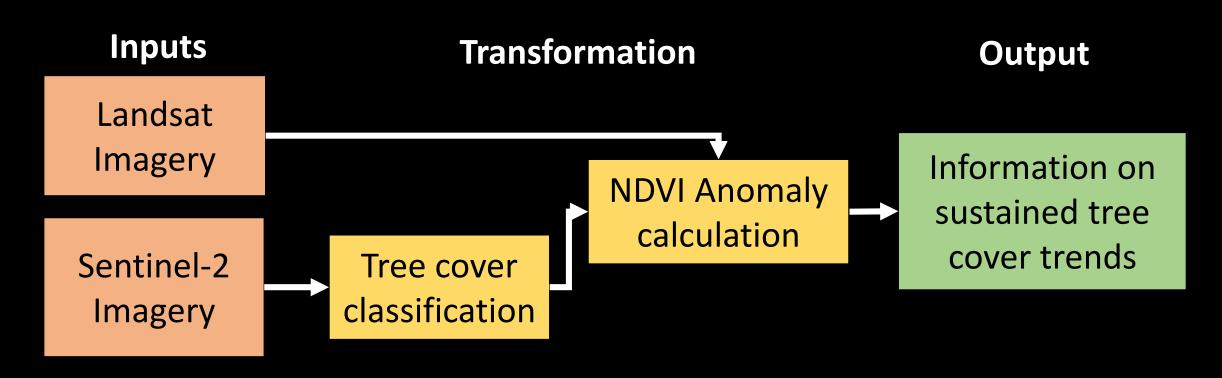


EVDT Framework pplied to the Yurok Tribe



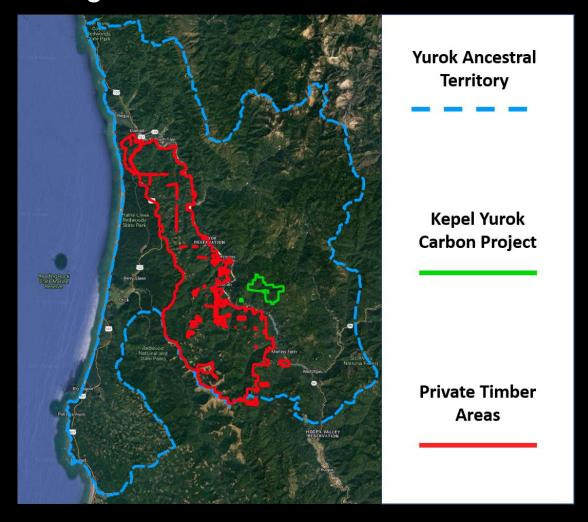
Satellite Data Analyses – Yurok Tribe

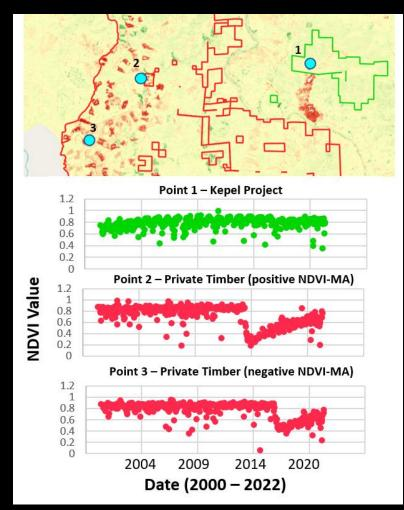
- Analysis of tree cover change used to gain insight into forest trends
- Utilized Sentinel-2 for tree cover classification in the present, and Landsat NDVI for analysis of trends over time in classified areas



Satellite Data Analyses – Yurok Tribe

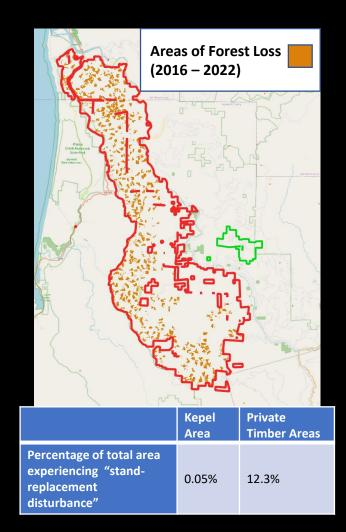
 Demonstrates NDVI analysis is useful for identifying forest trends in differently managed forest areas

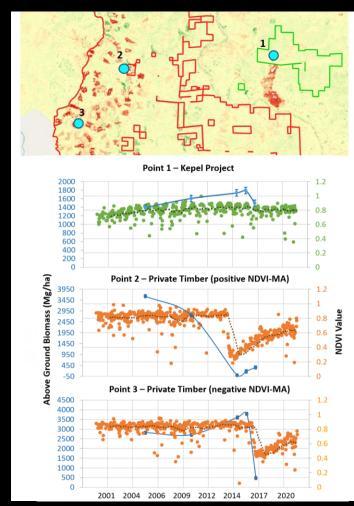




Satellite Data Analyses – Yurok Tribe

- Comparison of analysis to Hansen (2013) tree cover change builds confidence in trends identifying tree cover loss
- Comparison to biomass dataset (Yu et al., 2022) shows dip in biomass corresponding to tree cover loss, but slower recovery than NDVI



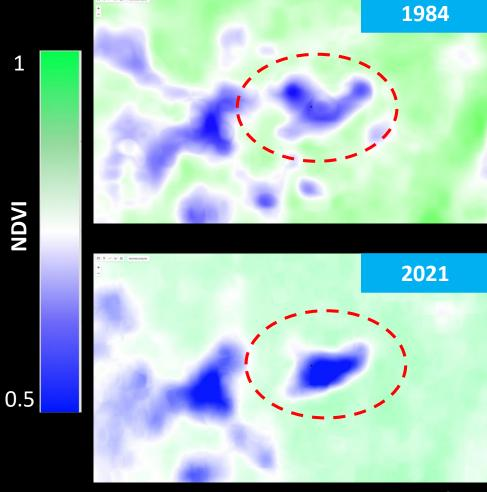


EVDT Principles – Data Integration

Satellite and ground data were combined to analyze conifer encroachment on

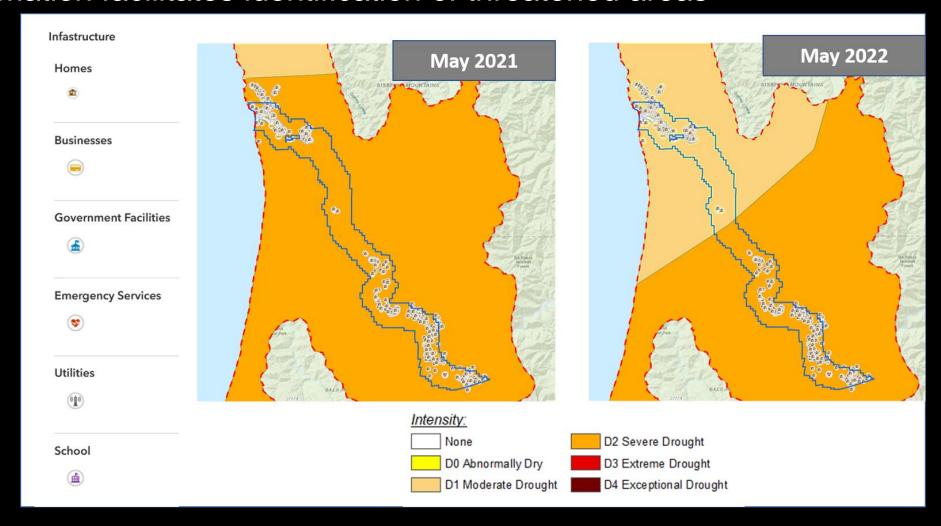
culturally-important prairies





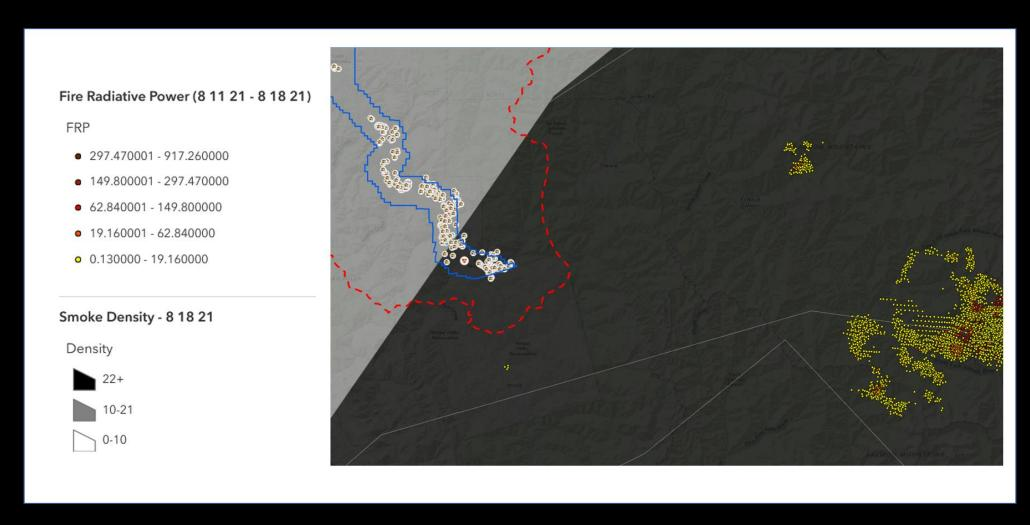
EVDT Principles – Data Integration

Integration of existing SRS drought products and Yurok infrastructure information facilitates identification of threatened areas



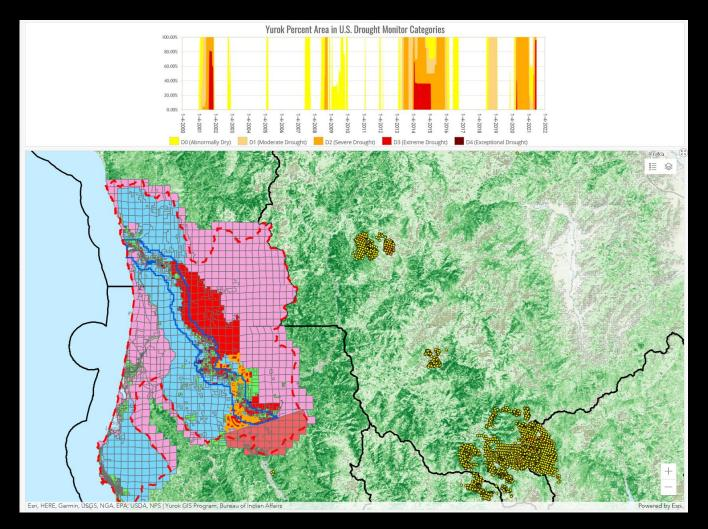
EVDT Principles – Data Integration

 Integration of existing SRS fire and smoke products and Yurok Tribe residence and infrastructure identifies affected homes and facilities



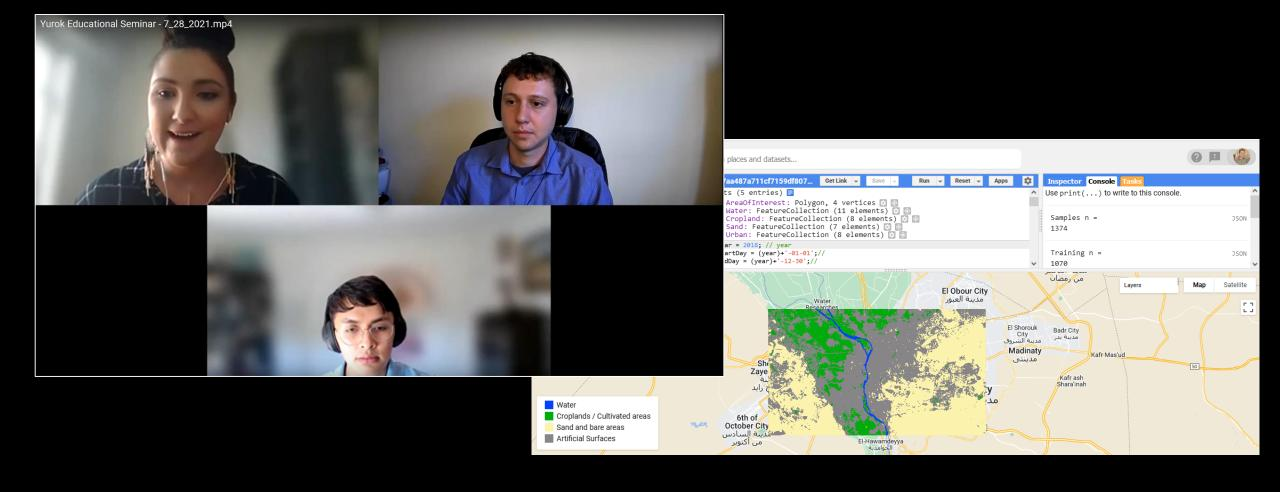
DSS Prototype

 Create web-based software where Yurok decision makers can interact with data to support decision making



Capacity Building – Yurok Tribe

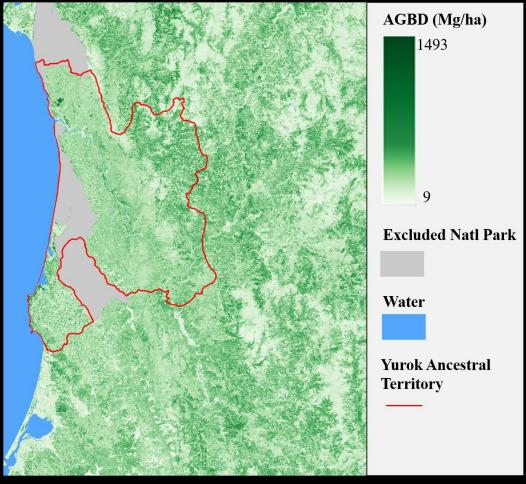
Conducting educational outreach and GEE trainings to build STEM capacity among Yurok students and others in northern CA



Next Steps - Satellite Data Analyses

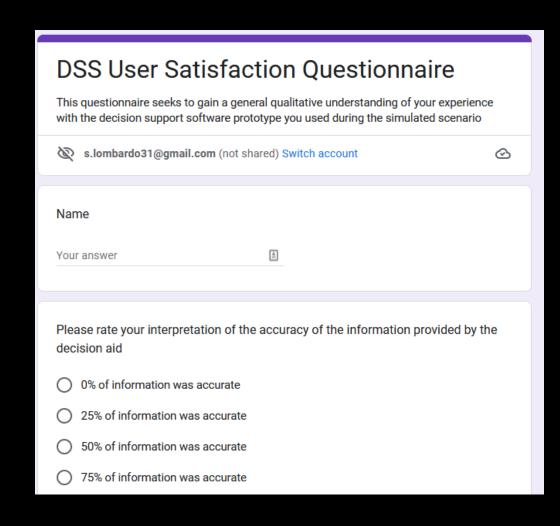
Ongoing analyses of above ground biomass for carbon sequestration projects

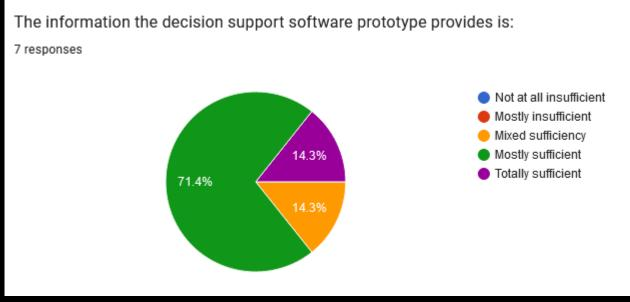




Next Steps: DSS Evaluation

Survey evaluation of prototype DSS to get stakeholder feedback





Conclusions

- Engaging stakeholders in every stage of DSS development process
 - New datasets and context revealed by stakeholders
 - DSS strives to meet objectives
- Use of EVDT integrated modeling framework promotes integration of environmental and socioeconomic data to help understand complex system for Yurok Tribe
- Satellite data spatial and temporal coverage provides useful supplement to decision making for Yurok Tribe
- The scientific and technological collaboration between MIT and the Yurok
 Tribe support nation building actions and strategic planning to address climate
 change and its impacts for the Yurok Tribe on and off their ancestral territory

Acknowledgments

- The funding for this work came in part from the Draper Scholar program.
- We would also like to thank our Yurok Tribe collaborators led by Javier Kinney, Amanda Ammon, David (DJ) Bandrowski, Dawn Blake, Dawn Baum, Alexandra Mojado, Shaonna Chase and Elaina O'Rourke and Tim Hayden.
- Yurok Tribe images were obtained courtesy of the Yurok Tribe.

References

- Bandrowski, D. J., & Lai, Y. (2015). *River Restortation Decision Analysis—2D Hydrodynamic Approach to Project Prioritization*. https://www.semanticscholar.org/paper/RIVER-RESTORATION-DECISION-ANALYSIS-2-D-APPROACH-TO-Bandrowski-Lai/4500348b505dfb33231c7daf199444353b1657f8
- Hansen, M. C., P. V. Potapov, R. Moore, M. Hancher, S. A. Turubanova, A. Tyukavina, D. Thau, S. V. Stehman, S. J. Goetz, T. R. Loveland, A. Kommareddy, A. Egorov, L. Chini, C. O. Justice, and J. R. G. Townshend. 2013. "High-Resolution Global Maps of 21st-Century Forest Cover Change." Science 342 (15 November): 850–53. Data available from: earthenginepartners.appspot.com/science-2013-global-forest.
- National Drought Mitigation Center (NDMC), the U.S. Department of Agriculture (USDA) and the National Oceanic and Atmospheric Administration (NOAA), "Data | U.S. Drought Monitor." https://droughtmonitor.unl.edu/Data.aspx (accessed Aug. 14, 2022).
- NOAA, "VIIRS (NOAA-20/JPSS-1) I Band 375 m Active Fire Product NRT (Vector data)," Earthdata.
 http://www.earthdata.nasa.gov/learn/find-data/near-real-time/firms/vj114imgtdlnrt (accessed Aug. 14, 2022).
- B. Manning and K. Reed, "Returning the Yurok Forest to the Yurok Tribe: California's First Tribal Carbon Credit Project.," Stanford Environmental Law Journal, vol. 39, no. 1, pp. 71–124, 2019.
- Reid, J., Zeng, C., & Wood, D. (2019). Combining Social, Environmental and Design Models to Support the Sustainable Development Goals.
 2019 IEEE Aerospace Conference, 1–13. https://doi.org/10.1109/AERO.2019.8741623
- Reid, J., & Wood, D. (2020). Interactive Model for Assessing Mangrove Health, Ecosystem Services, Policy Consequences, and Satellite Design Using Earth Observation Data. 71st International Astronautical Congress (IAC)wood w. https://www.media.mit.edu/publications/interactive-model-for-assessing-mangrove-health-ecosystem-services-policy-consequences-and-satellite-design-in-rio-de-janeiro-using-earth/
- Y. Yu et al., "Making the US national forest inventory spatially contiguous and temporally consistent," Environ. Res. Lett., vol. 17, no. 6, p. 065002, May 2022, doi: 10.1088/1748-9326/ac6b47.

Seamus Lombardo

Contact Information:

Email – seamuslo@mit.edu Linkedin - linkedin.com/in/seamuslombardo/

Title:

PhD Candidate and Draper Scholar

Affiliation:

Engineering System Lab,

Draper Scholar,

Department of Aeronautics and Astronautics,

Massachusetts Institute of Technology





