Overview of Land Use Resources



AB 617 Consultation Group December 10, 2018



Community Emission Reduction Program Requirements



Evaluate potential land use, transportation, and mitigation strategies



Identify engagement mechanisms to promote strategies outside of air district authority



Land Use Strategies to Consider

- Permit conditions requiring setbacks and buffer zones
- "Green zone" policies
- Zoning code amendments
- Processes to terminate incompatible land uses
- General plan updates
- Urban greening
- Sustainable Community Strategies
- EJ-related components of regional or local plans (e.g. SB 1000)
- Alternate truck routes



CARB Actions



Gas Station Risk Assessment

Health Data

Resources



Online Resource Center

- One stop shop for resources to support Community Air Protection Program implementation
- Continuously updated as new materials are developed



ABOUT OUR WORK RESOURCES BUSINESS ASSISTANCE RULEMAKING NEWS

Community Air Protection Program

< BACK TO ALL PROGRAMS

Community Air Protection

Program

About

News

Resources

Documentos en Español

Events

Community Identification

Community Air Protection Blueprint

CAPP Community Assistance Funding

Environmental Justice Blog

Contacts

Online Resource Center Technology Clearinghouse Subscribe

PRIMARY CONTACT

ACA

Community Air Protection Program Email CommunityAir@arb.ca.gov In response to Assembly Bill (AB) 617 (C. Garcia, Chapter 136, Statutes of 2017), the California Air Resources Board (CARB) established the Community Air Protection Program (CAPP or Program). The Program's focus is to reduce exposure in communities most impacted by air pollution. CARB staff has already begun working closely with local air districts, community groups, community members, environmental organizations, and regulated industries to develop a new community-focused action framework for community protection. We welcome and encourage your participation in this effort.

CARB Board Public Meeting - September 27 & 28, 2018

The Board considered the Community Air Protection Program community selection and program requirements at its public meeting in September.

MORE INFORMATION



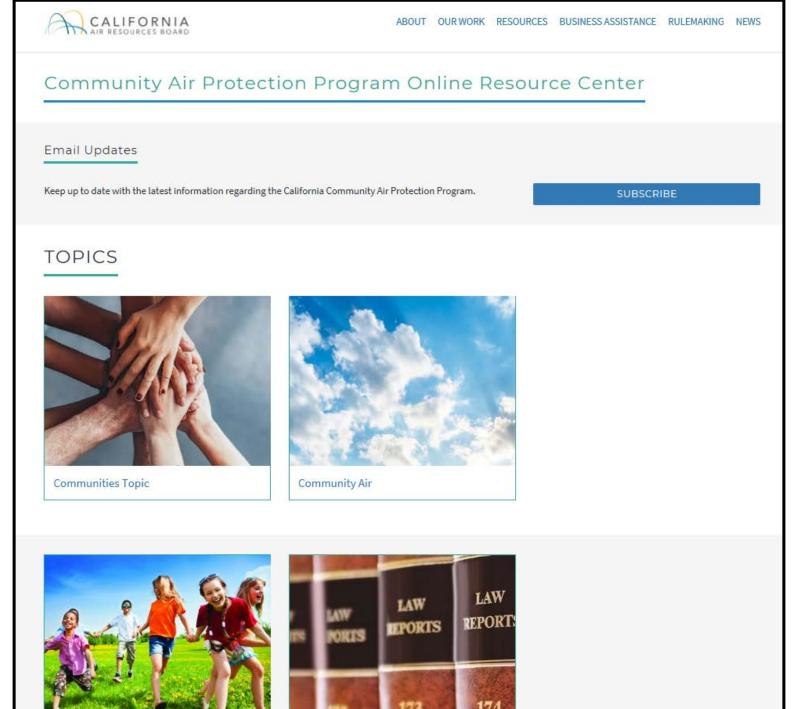
2018 Community Recommendations Staff Report



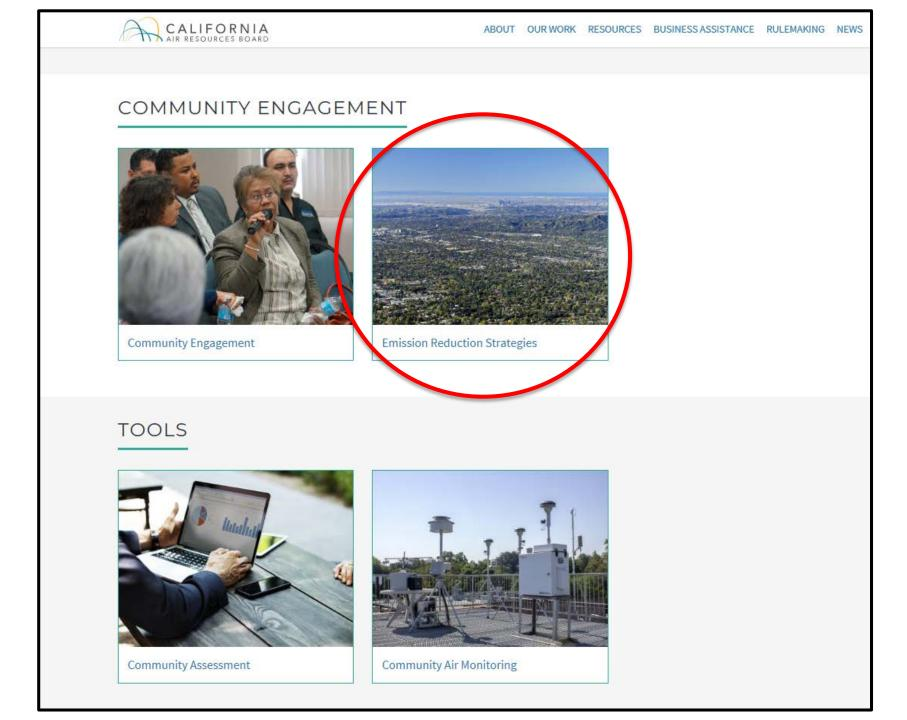
Final Community Air Protection Blueprint



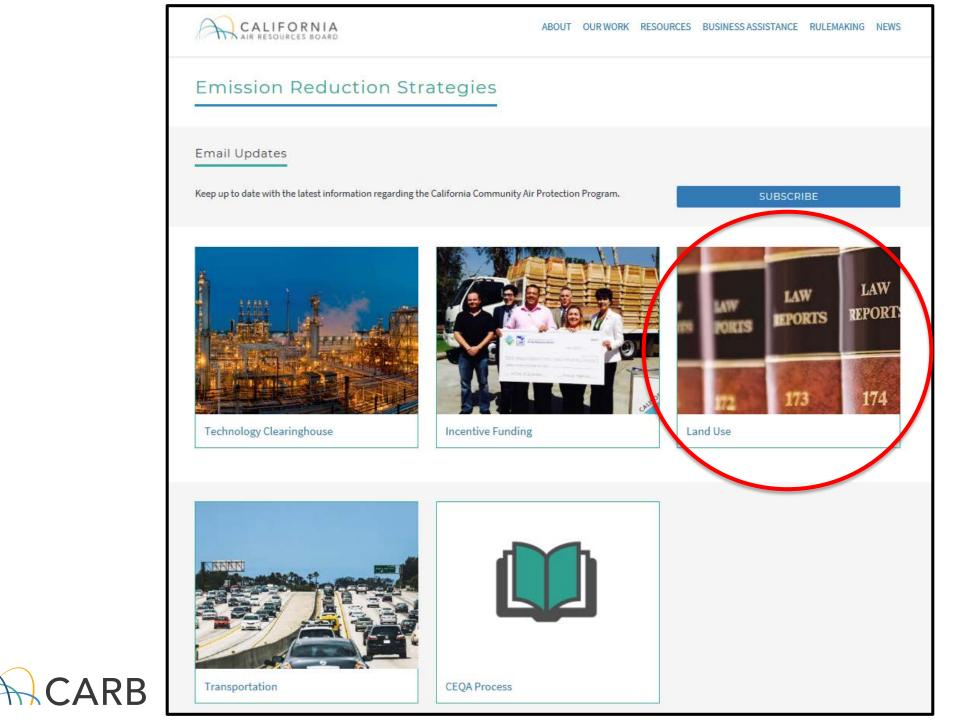
Community Air Protection Program Resource Center











Online Resource Center – Land Use

CALIFORNIA AIR RESOURCES BOARD

ΔRB

ABOUT OUR WORK RESOURCES BUSINESS ASSISTANCE RULEMAKING NEWS

Land Use

Community Air Protection Program	Smart growth land use strategies can reduce our dependence on cars, minimize energy consumption, and improve community air quality. Cities and counties can reduce exposure to air pollution in communities by requiring setbacks or buffers from major roadways and stationary sources, adopting green zone policies that establish more stringent development
About	requirements, and changing zoning codes to prevent incompatible land uses.
News	The below resources are organized alphabetically by the author. This is not intended to be an exhaustive list, but a helpful starting point for those interested in air quality and land use issues. This list will be refined and updated as new resources become available, and as public comments are received.
Resources	
Documentos en Español	Some of the links below lead to non-CARB resources, but provide information that may be helpful to individuals interested in air quality and land use. CARB cannot attest to the accuracy of these sites, and linking to a non-CARB site does not constitute an endorsement by CARB or any of its staff.
Events	
Community Identification	American Planning Association
Community Air Protection	Healthy Communities Policy Guide
Blueprint CAPP Community Assistance	American Planning Association's Healthy Communities Policy Guide. It identifies policy ideas for local, state, and federally elected officials aimed at improving community health and quality of living through planning.
Funding	Metrics for Planning Healthy Communities
Environmental Justice Blog	A set of healthy planning metrics that can be used to assess, measure, monitor, and report progress toward healthy planning goals. The tool leverages existing indicator systems, indexes, interactive maps, and literature about social determinants of health.
Contacts	
Online Resource Center	Plan4Health: Health in All Planning Policies Toolkit Toolkit containing reports, webinars, toolkits, community examples, videos, podcasts, and more about health in all planning.
My Health	It can be read cover to cover or looked at in pieces—each page can be a stand-alone document, to be used to inform and
Community Air Monitoring	ducate about active living strategies.

Land Use Planning Education

Policies and tools for land use best practices

Environmental Review tools

Related Research

Sustainable Community Strategy Information

10

Example Resources

Governor's Office of Planning and Research, California

General Plan Guidelines: 2017 Update

A general plan is the local government's long-term blueprint for the community's vision of future growth. The General Plan Guidelines document serves as the "how to" resource for drafting a general plan. The 2017 version includes legislative changes, new guidance, policy recommendations, external links to resource documents, and additional resources.

Institute for Local Government

Healthy Communities, Land Use, and Planning

Information on all of the Institute for Local Government's initiatives and resources regarding sustainable and healthy community design.

Land Use Planning Organizations & Websites

Webpage listing organizations that give direction, provide guidance, or offer resources on land use and planning in California, curated by Institute for Local Government.

Planning, Zoning, and Environmental Review Tools

Institute for Local Government's webpage for planning, zoning, and environmental review tools.

Understanding the Basics of Land Use and Planning Series

Webpage contains a series of resources designed to help California local officials in their efforts to plan and develop healthy communities that are socially, economically, environmentally and fiscally sustainable.



Example Resources

California Air Resources Board

Air Quality and Land Use Handbook

General reference guide for evaluating and reducing air pollution impacts associated with new projects that go through the land use decision-making process.

Research on Land Use and Transportation Planning

California passed Senate Bill 375 requiring metropolitan planning organizations (MPO) to develop Sustainable Communities Strategies to illustrate how integrated land use, transportation, and housing planning will achieve regional greenhouse gas targets. The research projects listed offer insight and solutions for MPOs, local governments, and consumers.

Transportation Research Board

Mitigating Diesel Truck Impacts in Environmental Justice Communities: Transportation Planning and Air Quality in Barrio Logan, San Diego, California

Describes policies to mitigate local diesel truck impacts resulting from goods movement activity at two port facilities and to improve traffic operations in the communities of Barrio Logan in San Diego, California, and Old Town in National City, California, both low-income communities of color.



Discussion Questions

 How can we work together to support engagement on land use and transportation planning?

• What tools or resources would be helpful to include in the Resource Center?

 How can we make the Resource Center a more user-friendly and effective tool?

