

#### **Community Meeting**

#### Study of Neighborhood Air near Petroleum Sources (SNAPS)

JULY 8, 2019 CULVER CITY SENIOR CENTER

#### Outline



Introduction and Motivation

Scope of Work

Monitoring Equipment

**Potential Monitoring Sites** 

**Next Steps** 

Q&A



#### What is SNAPS?

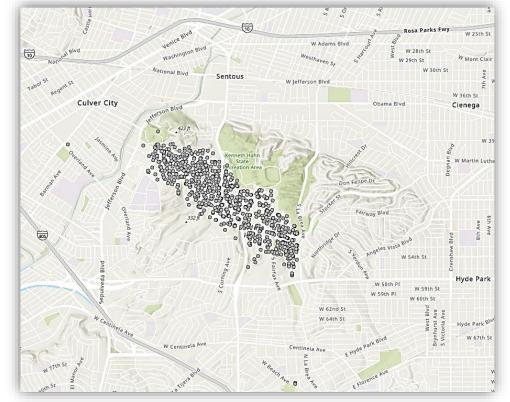
Study

Neighborhood

near

Petroleum

Sources





#### Motivation for SNAPS

- Exposure concerns raised by communities
- Aliso Canyon underground natural gas storage leak
- California Council on Science and Technology (CCST) recommendations
- Part of broader CARB effort to understand impacts of oil and gas operations



#### First Round Communities







## SNAPS Scope Program Goals

**Characterize air quality** in communities near oil and gas operations

**Identify pollution** sources as feasible

Analyze data for possible health risks

#### **Major Pollutants**

**Toxic Air Contaminants** (TACs)

**Volatile Organic Compounds** (VOCs)

**Criteria (Smog Forming) Pollutants** (particulate matter, carbon monoxide, sulfur dioxide, ozone)

**Metals** 

**Glycols** 

Hydrogen Sulfide

Methane



## Stationary Trailer



Limited-term, intensive air pollutant monitoring

State-of-the-art instrumentation

Capability to monitor over 200 pollutants





#### Mobile Monitoring Vehicle

Community and near-source air pollutant screening
Provide measurements as needed away from trailer
Can be used to supplement trailer monitoring

#### Pollutants:

Methane

Carbon dioxide/monoxide

Hydrogen Sulfide

BTEX

Speciated VOCs





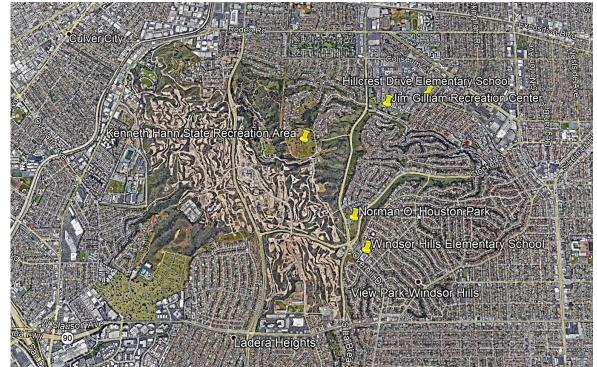
#### Communicating Results

Response Tier	Pollutant/criteria	Time to Public Posting of Data	Agencies included in analysis	Agencies notified if Standards are Exceeded
Tier I Data collected in real time	CH <sub>4</sub> , H <sub>2</sub> S, O <sub>3</sub> , CO, Black Carbon, PM <sub>2.5</sub>	Hourly <sup>(1)</sup>	CARB OEHHA	Air districts
Tier II All other data	Toxic air contaminants (TACs), non-TAC VOCs and metals	With published study <sup>(2)</sup>	CARB OEHHA	Air districts CalEPA

Note: If data show potential for immediate health impact, CARB and OEHHA will notify CalOES immediately. If preliminary data show potential levels of concern, CARB and OEHHA will evaluate and inform districts and communities as appropriate.

- (1) Results streamed hourly on project website.
- (2) Study will be published as quickly as possible.







KENNETH HAHN STATE RECREATION AREA

WINDSOR HILLS ELEMENTARY SCHOOL





- <1/8 mile downwind of Inglewood Oil Field</li>
- Downwind of gas plant and La Cienega Blvd
- 1/4 mile downwind of Inglewood Oil Field
- Close proximity to La Brea Ave, Stocker St



NORMAN O. HOUSTON PARK



- 1/8 mile downwind of Inglewood Oil Field
- Close proximity to La Brea Ave, Stocker St

JIM GILLIAM PARK AND RECREATION CENTER



- 1 mile downwind of Inglewood Oil Field
- Adjacent to La Brea Ave

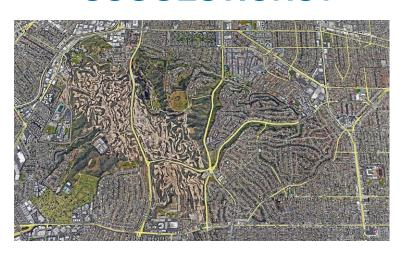


HILLCREST DRIVE ELEMENTARY SCHOOL



- 1 1/3 miles downwind of Inglewood Oil Field
- Close proximity to W Martin Luther King Jr Blvd

#### **SUGGESTIONS?**



CARB is looking for input from the community. Are there other locations we should consider?



## What are the next steps?

#### **Future Community Meetings**

Air monitoring kickoff meeting Mid-monitoring meeting Final report meeting

## Data Analysis and Final Report


CARB

**OEHHA** 

Final report community meeting

Discuss results and conclusions

Explore follow-up measures and broader solutions, as appropriate





# OEHHA Evaluation of Potential Health Risks



Compare short- and longer-term exposure levels to health-based guidance values

Acute, 8-hour, chronic Reference Exposure Levels (RELs)

Cancer potencies

Characterize potential health risks

Follow up on measured chemicals without existing guidance levels



## What are the next steps? (cont.)



#### If elevated concentrations found:

Attempt to determine the source

Coordinate with SCAQMD and DOGGR

Work with operators and industry to pursue solutions

Explore broader solutions, as appropriate



#### Resources and Contact Information

- Project webpage
   https://ww2.arb.ca.gov/our-work/programs/study-neighborhood-air-near-petroleum-sources
- Visit project webpage to Subscribe and receive email updates
- Email us at SNAPS@arb.ca.gov or call contacts below:

# Events & General Project Questions Carolyn Lozo, Chief Oil and Gas and Greenhouse Gas Mitigation Branch California Air Resources Board (916) 445-1104

Air Monitoring Technical Questions
Walter Ham, Manager
Advanced Monitoring Techniques Section
California Air Resources Board
(916) 322-8116